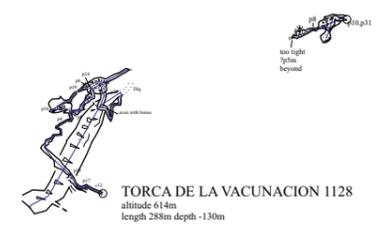
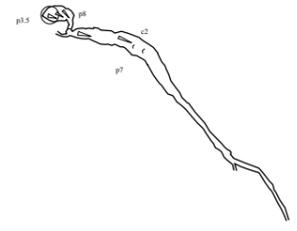


TORCA TORTILLA
altitude 625m length 35m depth



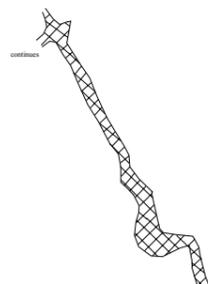
TORCA DE LA JUNQUERA (TORCA DEL AVELLANO) 055
length 150m depth 43m



TORCA DEL ZORRO 484
altitude 620m
length 77m, depth 56m

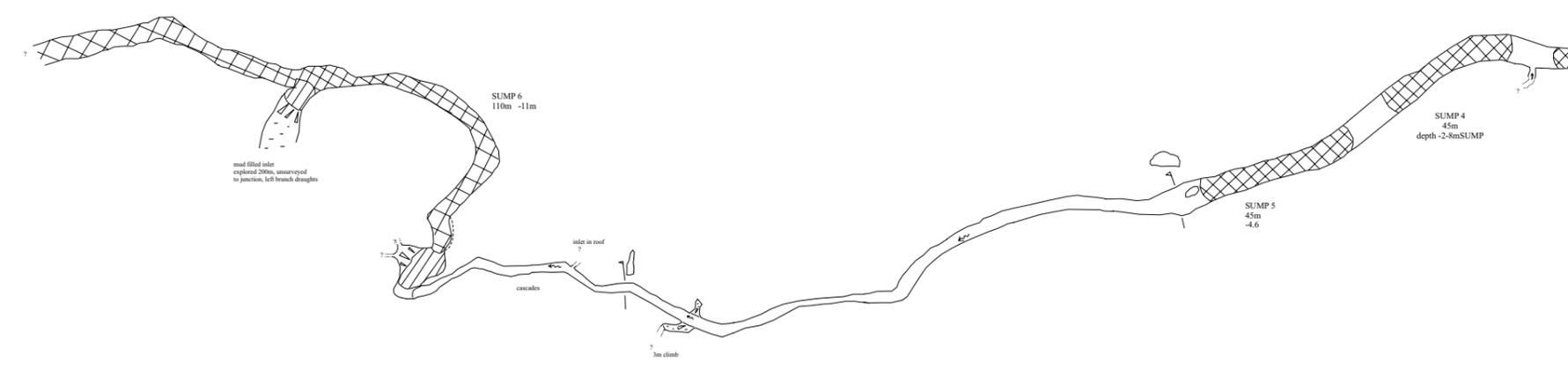
TORCA DE LA VACUNACION 1128
altitude 614m
length 288m depth -130m





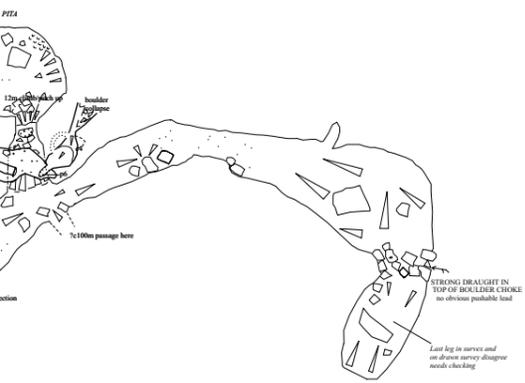
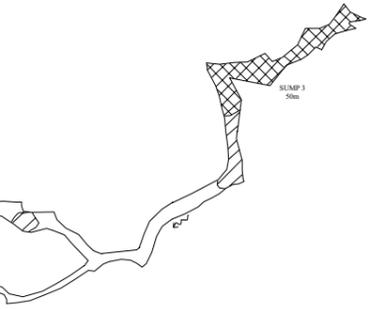


CUEVA DE ESCARABAJO 043
altitude 620m length 105m depth 34m





TORCON DE MUESA 052
CUEVA BORNEA SCD2004
altitude 565m length 211m depth 45m



CUEVA VALLINA

Arredondo, Cantabria, Spain.

Surveyed 1989-2004 by Matienzo Expedition, Espeleo Club Tortosa, AA.EE.T. Valls.

BCRA Grade 5c

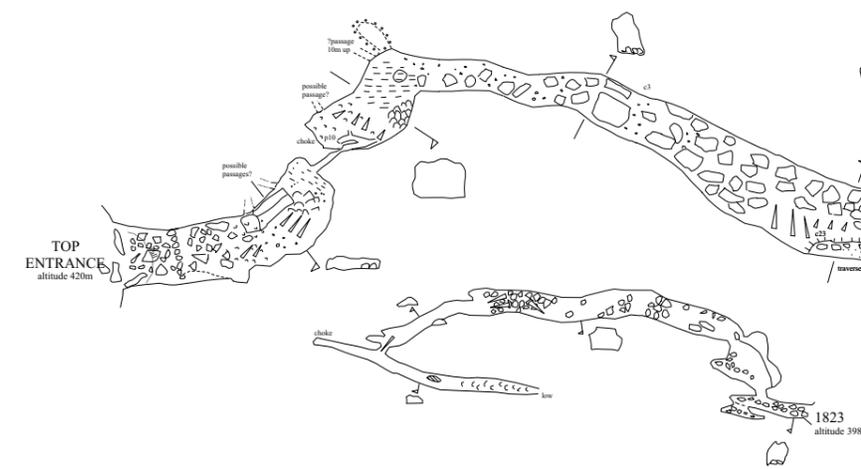
Length 32 575m

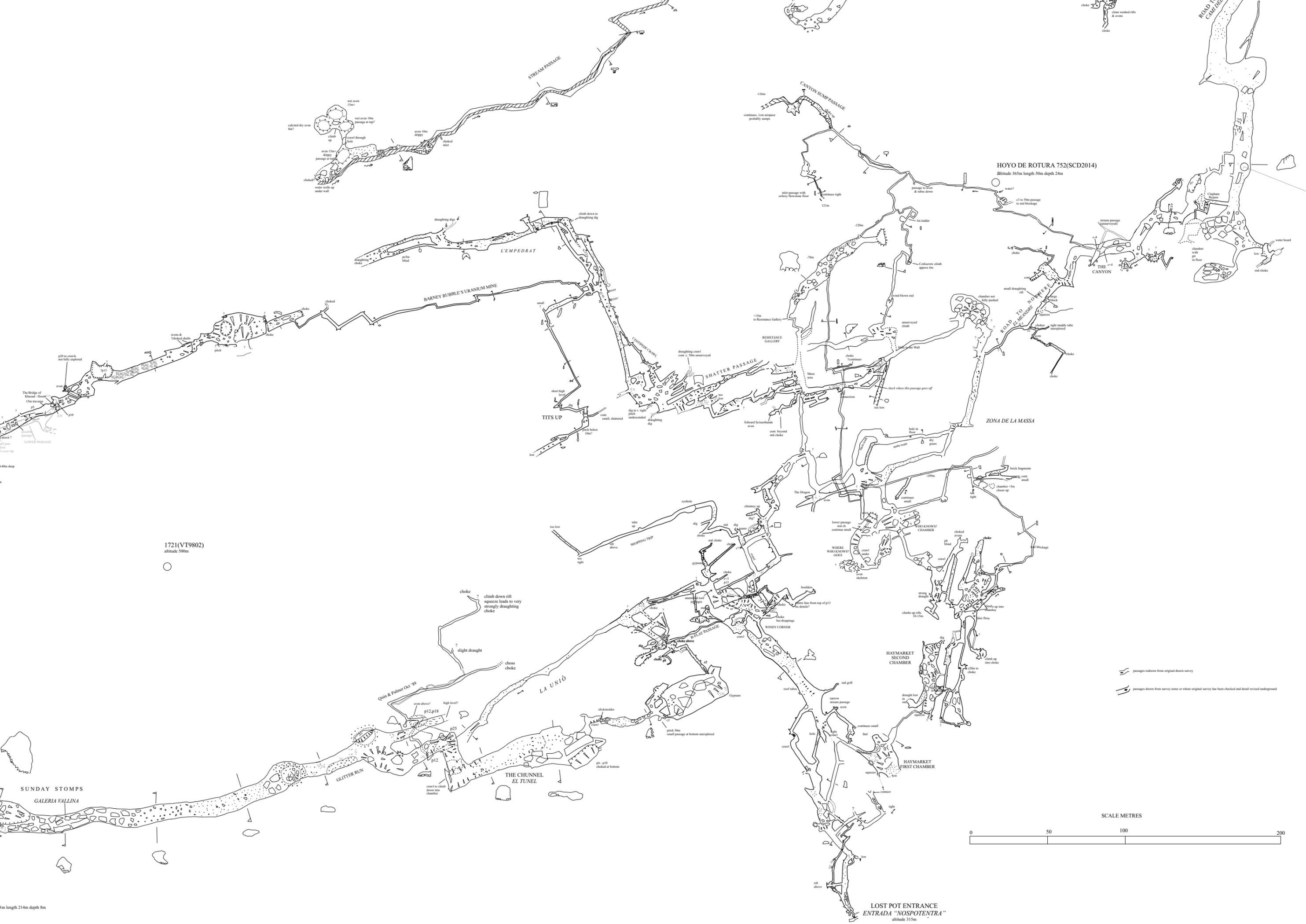
*(length includes approx 3574m surveyed by ECT,
AA.EE.T.V not drawn on this survey)*

Depth 193m.

Drawn by Alasdair Neill 2002, updated to August 2004.

Other sites include information from Matienzo Expedition and Speleo-Club de Dijon surveys.






1721(VT9802)
altitude 500m

HOYO DE ROTURA 752(SCD2014)
altitude 365m length 50m depth 24m

SCALE METRES



LOST POT ENTRANCE
ENTRADA "NOSPOTENTRA"
altitude 315m

passages redrawn from original drawn survey
passages drawn from survey notes or where original survey has been checked and detail revised underground

8m length 214m depth 8m



TORCA DE ROTURA 753 (SCD2013)
altitude 418m depth 71m
(plan displaced)