

# Introduction

This report covers the expedition speleological work in the permit area 17 shown in figure 1 below

in the period from November 2022 to October 2023. This covers Ribamontan al Monte south of the A-8 autopista, Solorzano, Entrambasaguas east of the CA-651 and Ruesga north of Cruz Uzano. The permit also covers work in Cueva Vallina which was proved to link hydrologically with the South Vega system in Matienzo in 2016. The expedition has agreed formal agreements with Club de Espeleología la Cambera to jointly work the Ribamontan al Monte area and with Espeleo Club Tortosa to work in Cueva Vallina.

This year some time was spent on a number of projects including: work to connect Fridge Door Cave (1800) to Cueva-Cubio del Llanio (3234) and to locate and then excavate and make stock proof a new entrance needed for better and safer access for divers; stabilising Giant Panda Entrance (2691) which had started to

Fig 1 Expedición Británica área de permiso para el 2023

11 12 15

17

9

collapse and installing a large diameter tube to protect from any further collapse; and with easier access via Torca la Decepcíon (4732) undertaking a resurvey of *Rocky Horror* to *Duckham's Sump* area where some 1.235km of resurvey were completed.

Matienzo Caves - newly surveyed caves November 2022 to October 2023						
Cave	Nama	A #0.0	Grid Ref	Previous	New length	Extra
Cave	Name	Area	Datum ETRS89	length (m)	(m)	length (m)
0733	Cueva Vallina	Arredondo	30T 450017 4792405	36771	37536	765
1800	Fridge Door Cave	Riaño	30T 451162 4800782			818
5368	Vaca Bypass	Riaño	30T 451279 4800925			408
0107	Cueva Hoyuca	Riaño	30T 451816 4799805	70059 <sup>1</sup>	<b>72973</b> <sup>2</sup>	234
4732	Torca la Decepción	La Secada	30T 453011 4798395			215
3234	Cueva-Cubio del Llanio	Riaño	30T 451519 4800779			23
5369	Tomb of the Oil King	Trillos	30T 448137 4794052	0	365	365
0258	Torcón de la Calleja Rebollo	Seldesuto	30T 448780 4795064	7902	8208	306
4867	Resurgence	El Rincon	30T 451027 4805506	0	155	155
2538	El Cubillon	Moncobe	30T 446058 4796484	2522	2673	151
5023	Villanueva resurgence	Villanueva	30T 447757 4804095	782	915	133
3254	Shaft	Seldesuto	30T 449046 4793657	0	105	105
8000	Cueva del Anderal 1	Ozana	30T 453958 4794801	80	185	105
4669	Torca del Dron	S Vega	30T 452097 4794840	499	593	94
5336	Bus Stop Cave	Beranga	30T 451600 4806553	0	80	80
3450	El Suto	San Antonio	30T 445949 4800807	139	216	77
0085	Abrigo de la Cuevona	El Camino	30T 452748 4796771	0	47	47
	Cueva La Centinela	Hazas de Cesto	30T 452779 4805796	0	44	44
3355	Cave	S Vega	30T 451361 4795347		43	43
0151	Cueva del Anio	La Secada	30T 451488 4797364	0	41	41
0713	Fuente Aguanaz	San Antonio	30T 446482 4801430	4738	4776	38
	Cave	Trillos	30T 448063 4794077	0	35	35
2908	Bus Stop Shelter Cave	Cobadal	30T 448032 4798083	0	35	35
	Cave	Bosmartín	30T 449508 4796801	0	24	24
5321	Shaft	S Vega	30T 451396 4795364	0	21	21
1149	Cave	Seldesuto		0	20	20
	Cave	Trillos	30T 449138 4793611	0	20	20
	Shaft	Trillos	30T 448070 4794076	,	19	
	Arch Cave II	Hazas de Cesto	30T 448110 4794175	0	18	19 18
	Four Entrance Cave	Hazas de Cesto	30T 452673 4805889	0	17	17
	Cave	Trillos	30T 452888 4805803	0	15	17
	Shaft	Seldesuto	30T 448075 4794041	0	11	11
	Vaca-Cud	La Secada	30T 449227 4794321	0	14	14
	Cave	Villanueva	30T 452517 4796638		12	
	Shaft	South Vega	30T 447955 4803684	0	11	12 11
	Cave	El Naso	30T 451899 4794331	0	10	10
	Cave	Beranga	30T 451437 4797163	0	9	9
	Shaft	Trillos	30T 451834 4806683		10-50	
		A STATE OF THE STA	30T 448055 4794080	0	9	9
	Cave	Cubija	30T 449980 4796598	0	9	9
	Cave	Seldesuto	30T 448345 4794172	0	8	8
	Ravine Cave	Hazas de Cesto	30T 452887 4805835	0	5	5
5340	Cave	Beranga	30T 451777 4806653	0	5	5
		l new cave surveye				4574
(1) Four Valleys System, (2) Length Includes sites 1800 and 5368 both joined via 3234 in 2023						

Just over four and a half kilometres of new cave were found and surveyed in 2023 as well as identifying and recording some seventy seven new sites and entrances. The main finds this year

were in: Fridge Door Cave (1800); Cueva Vallina (0733); and new sites Vaca Bypass (5368) and Tomb of the Oil King (5369). A number of surveys are in the process of being completed and will appear on the Matienzo Caves Project website (<a href="http://matienzocaves.org.uk/page1.php">http://matienzocaves.org.uk/page1.php</a>) when complete along with details of all the sites and caves found in our permit area.

### Research Work

After the gap caused by Covid 19, the bat survey work has resumed with five species of bats



identified in over 13 active sites. A separate report on their work will be uploaded to the Matienzo Caves Project website.

A team led by Dr Peter Wynn of Lancaster University started the Speleothem Phosphate Palaeothermometer project aiming to provide a breakthrough in the field of temperature

reconstruction by developing a new palaeothermometer using phosphate-oxygen isotopes contained within speleothems. The NERC-funded project uses Cueva-Cubío del Llanío (3234) in Riaño as the collection centre. As part of this work 150 litres of sample water were collected for transport back to Lancaster for testing.

No water tracing took place partly due to the dry weather conditions during expedition times; we expect to resume this work in 2024.

# **Southern Sector**

Cueva Vallina (0733)

At the end of the Sunday Stomps the climb at the end of the large passage from the top entrance


was climbed and over three trips over 700m of mainly large passage (Top Level Continuation) was found. One passage was found going back



above the Sunday Stomps before connecting back into the main passage. A climb and some leads are left to be looked at in 2024.

The work in the area around *Zona Blanca* and *Swirl Chamber* continued to tie up some loose ends and confirm links between passages. Exploration in this section of the cave is now complete.

Nearer the entrance, a side passage off the *Sunday Stomps* was found. This consisted of 42m of passage with numerous gypsum flowers on the walls, and so it was named *Gypsum Paradise*.



Jim Lister and Mark Smith dived upstream sump 9 to find it to be only 7m long to 120m of low then flat-out passage that is still going, but small. It has yet to be surveyed.

### South Vega

Over thirty caves were visited in this area, including 14 sites inspected as part of the Bat Project -

most had active bat occupation. There were several trips into Cueva del Comellantes (0040) including a Citizen Science meet, leading people (including children) in a search for bats. This proved very successful and popular with about 12 Schreiber's bent winged bats, 6 lesser horseshoe bats and 1 greater horseshoe bat located and identified.

In Torca de Azpilicueta (0333), an attempt was made to survey the *87 Series* that goes off next to the rift pitch prior to the big pitch however rigging proved too problematic due to excessive muddy and flaky walls and

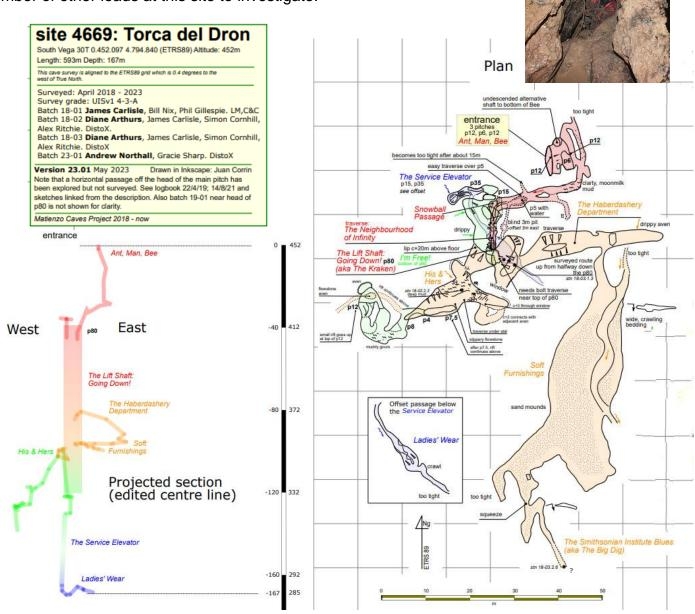
it was decided the best option would be to rig and survey site 0675 that intersects this series and

Cueva del Comellantes

Citizen Science meet

survey from that end.

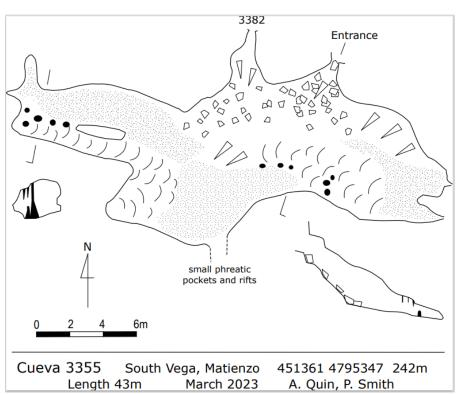
At Torca del Dron (4669), nearly 100m of new cave was surveyed in the *His & Hers* area. The "water splash" pitch was dropped followed by two more pitches then a muddy crawl to two further pitches that both entered the same chamber where there was no way on. There are still a number of other leads at this site to investigate.



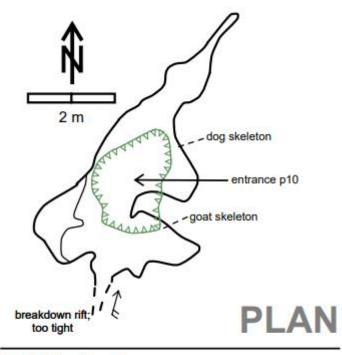
Page 4 of 23

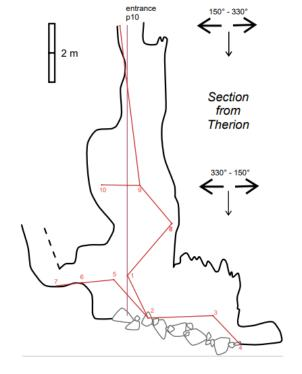
Cave 3355 was pushed and surveyed to 43m.





A 21m-long new site (5321) on the edge of a wood, covered in cut branches, was 10m deep to a small chamber with a short passage opening up to a clean washed aven.






# 5321:shaft

South Vega 30T 451396 4795364 (Datum: ETRS89) Altitude 223m Length 21m Depth 11m Surveyed by Martyn Grayson and Jess Eades, April 2023 Drawn in CaveRenderPro by Juan Corrin

A significant development was at Tablons (0242) where a comprehensive check for where the main draught comes from was made and a rift passage was pushed in the final chamber to two strongly draughting leads that now need some digging work. The rift passage is tight but should be passable by moving loose fill and rocks on the floor at this



key site.

At Volcano Cave (1391) the dig in the final chamber was checked out.



This "dig" had partly collapsed since the last visit over 10 years ago. To make progress, shoring and significant digging is now needed. This is a key site between Reñada and Vallina due to its strong draught that must be related to at least one of these caves.

Elsewhere on South Vega the shaft 2082 was descended to 5.7m. A number of other sites were identified but most were choked and considered not realistic pushing prospects.



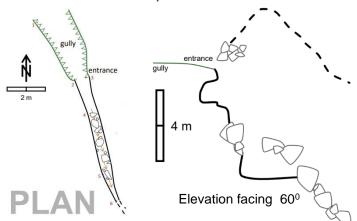
#### **Seldesuto**

Shaft (3254) was pushed and surveyed over three trips to a depth of 89m and surveyed length of 105m. The base needs more work to make progress although it may be possible to swing into a pitch higher up. It needs checking out for

### 5209: shaft

Seldesuto 30T 449227 4794321 (Datum: ETRS89) Altitude 463m Length 11m Depth 9m Surveyed by Martyn Grayson, April 2023

Drawn in CaveRenderPro by Juan Corrin



draughts in hot weather to identify best prospects.

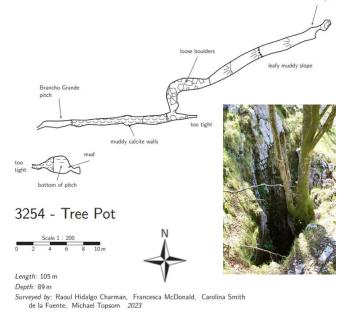
Another shaft (5209) high on the hill was dropped into a rift for 15m to where more work is required. This also needs checking for inward draughts in hot weather.

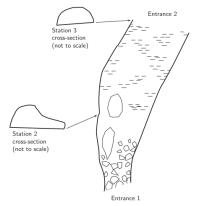
Another cave (1149) named "Oh no, I ordered a Heineken!" was found, it is a descending twin entrance tunnel for 20m with no prospects.


Two new shafts were found (5329 & 5330) which dropped to chokes at 5m and 25m respectively and shaft 2796 was pushed down a 30m pitch to a flat floor with no way on.

Over seven trips in the entrance series in Torcón de la

Calleja Rebollo (0258) leads were checked out and about 300m of previously unsurveyed passages were surveyed. This area has now been well checked out and future prospects are further into and at the end of the cave.








.: Surveyed by: Raoul Hidalgo Charman, Francesca McDonald, Michael Topsom 2023

Length: 20 m



Page 6 of 23



Page 7 of 23

### Trillos (Alisas area)

An area and depression below the viewpoint at Alisas was examined and ten new sites were

found and pushed. The most extensive was called Tomb of the Oil King (5369) at 365m long



and 90m in vertical extent. This site is quite complicated with a number of loose and dangerous boulder areas. Work was needed to stabilise some of the boulders to allow safer access and allow pushing at the bottom. The final boulder choke was pushed down but



boulders choked any further way on. A survey was completed in October 2023 and is being drawn up and will appear on the Matienzo Caves Project website.



Of the other sites found, cave 5372 was pushed to a tiny streamway with no way on and surveyed to 35m; cave 5370 was surveyed to 15m to a chamber and



small sink and has bats present; cave 5371 was surveyed to 20m and was pushed to a pitch head but soft rock made bolt placement difficult; cave 5374 was pushed to boulders blocking access to

a pitch and so needs work to gain access. Another five new sites were less promising although a

resurgence (5375) does draught well.

## North Vega including Cubija valley and El Naso

At the strongly draughting dig 0813, that is situated above a blank area of the North Vega System, was worked on a number of occasions to progress down a rift by removing fill and loose rock. Two new sites with some promise were located (5323 and 5325) however both need more work to progress.

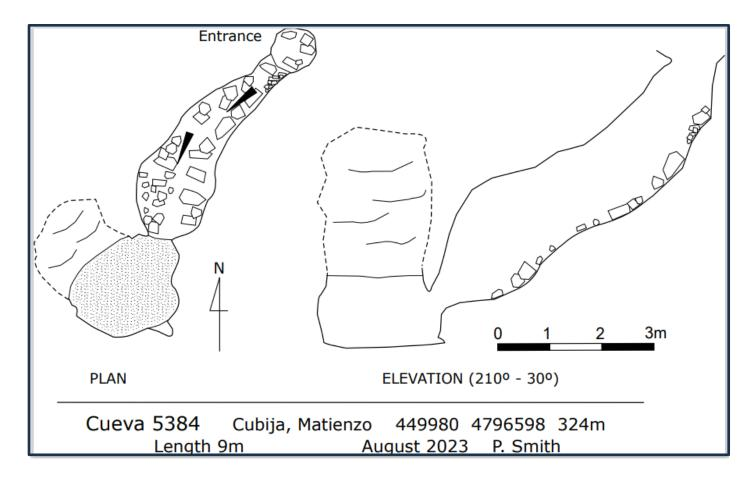
Cueva Dana

In Cueva del Molino (Agua) (0059) possible bats were seen, but too high up to confirm - viewing to confirm will need a very strong light! An ecological meet held by the Cantabrian Speleological Federation was well attended by cavers from across Cantabria. The aim was looking at the different fauna in the various cave environments as you move from the entrance




to the inner area with no daylight. Nearby a new site Cueva Dana (5387) that draughts strongly was found by a dog named Dana. It was dug down 3m to a tight section where a boulder fill will need to be removed to make progress.

A new cave, 5384, above a pylon, is a steep scramble down to a restriction then a 1.5m climb down to a chamber with a mud floor and a 6m aven.



### El Sedo, La Colina, Cubilla and Ozana

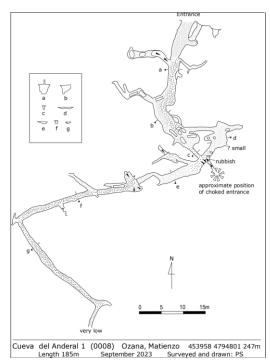
As part of the Bat Project, Cueva del Concebo (0012) and



Cueva de Cuatribu (0013) were found to have active bat presence with four species identified in the latter cave. Cueva del Anderal 1 was pushed and re-surveyed.

On Mullir the shaft 1451 was pushed down 5m to where a tight slot stopped progress. It now needs work to remove

loose rock to continue. A chamber can be seen below but no draught was felt. At Ozana, cave 3884 was checked and is thought to be worth digging as it has some promise. Cueva de Tiva (0026) was checked for draughts at a blockage. Draughts were found from boulders high up and also low down on the left with a 10m difference in vertical beight between the locations, more work is needed to investig




height between the locations, more work is needed to investigate these sites.

# The North-East Sector and The Four Valleys System

#### La Secada

Here, the main work was in Torca la Decepción (4732) where, over



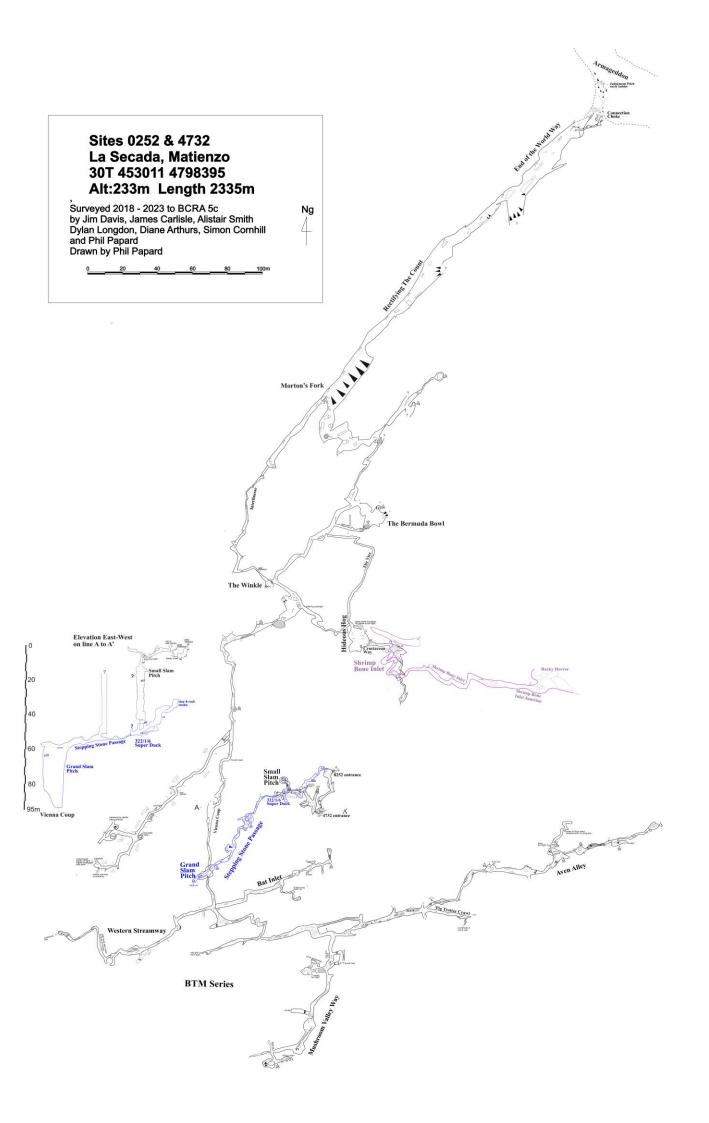
Hog as well as checking side passages in the same area. This entrance was then used to check for leads in Shrimp Bone Inlet, Rocky Horror and the Trident Series in Cueva Hoyuca (0107). The main surveying work was carried out in Shrimp Bone Inlet, where over 200m of passages were found. The route into the Trident Series is via a climb up the south wall from near the start of Rocky Horror to an old "campsite" chamber. A number of leads in Trident were noted and still

six trips, the rigging bolts were replaced with stainless captive type as the previous bolts had rusted. The main work was finding a bypass from the Griffins Club area to Hideous





need pushing and surveying. Using this entrance, a 1.235km of resurvey from Rocky Horror to Duckham's



Sump area was completed. An inlet off the east of *Vienna Coup* was pushed and surveyed for 142m to where it closed down. There are still a number of climbs and possible digs to be looked at in the cave. The north wall at the end of *Rocky Horror*, where a possible passage is shown on the original survey, could not be reached due to high water levels at Easter and still needs checking out in 2024 as this lead may be important. This is because the extensions in Cueva Lueva (0114) suggest there could be higher level passages in this direction.

Passages off the *Big Bang Burger Bar* area of Cueva Llueva (0114) that were first found in 2014 were examined and a number of leads pushed. A climb bolted to within about 15m of the top ran out of rope so still needs to be completed. A number of small side passages and digs were identified but more work is required.

The river around the sinks at Carcavuezo have recently been cleared of debris by



the local authority with the aim of reducing flooding. This work included clearing the overflow channel from the sinks to near the entrance to Cueva de Carcavuezo (0081). The main entrance was found to be blocked by logs, but below at the end of the

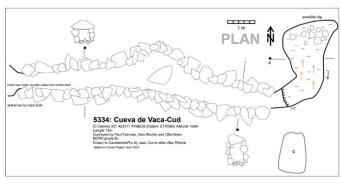
overflow channel a site was found that should be fairly easy to open as an alternative entrance. In the past, an entrance in this area had been found (3895) but subsequently blocked by flood debris.

One of the more improbable caves was found adjacent to the main road in Matienzo just to the south of the river bridge. What looked just like an outlet for a field drain aroused enough interest

for one member to get a







light and explore in his normal clothes, finding it was in fact a cave (Vaca-Cud, site 5334). He returned with a team and surveyed the 14mlong cave. It has limited prospects, but does show that the limestone does extend to the valley floor in this area.

At Cueva del Anío (0151) a tight rift not on the survey was found and this was pushed, and the cave surveyed to 41m where more work will be needed to make more progress. At La Cuvía (0086) the end was pushed until it became too tight. A number of sites in key locations continued to be dug with some progress but more work is needed. Site 2770 was dug to 9m but still needs more work. Extensive digging took place at Apprentice Cave (2108), but prospects now look



poor, and attention moved to dig 2101 which was progressed for 5m. Socks (1017) is a strongly draughting site on the west of the valley that has many very strongly draughting sites nearby. It is situated not very far from the end of the North Vega System. The pitch in Socks was opened up to make it larger for better access and digging will continue. Site 2770 was dug to 9m long but still needs more work.

Eight new sites were found and recorded; all would need significant digging including shaft 5364 which was partly blocked by a tree trunk 3m down. Two further rifts can be seen dropping a further 3.5 m and 4.5m - removal of the tree trunk is needed to access these rifts.

#### Fresnedo

Site 2522, that should link into Cueva del Torno (2366), was dug at the bottom of the entrance shaft. It was found to need shoring to protect the person digging when more work takes place. The draughting dig (2414) below the east side of the road to Solórzano was dug on two occasions and more work is needed. Shaft 2662 could not be found - it looks like it may have been filled in.

#### Riaño

At Cueva-Cubío de Llanío (3234) the dig at the end of High Pulse was pushed through into Fridge



Door Cave (1800) and made larger for better access. These connections extended the Four Valleys System to well over 72km. Using this route - instead of diving - the traverse above "Jaws" pitch was pushed. It closed down, but a passage below continues small but passable with some work. A traverse line above sump 2 was installed to

make access to sump 3 easier and safer. A large void

was noted past the boulder choke in this area that needs bolting to access. The possible link from Fridge Door Cave to Cueva de la Espada (0103) was checked out from the downstream Espada end. There are a few possibilities, and it may require




digging from both ends to get the link. At Fridge Door Cave (1800), the point close to the surface (Stairway to Heaven) was accessed by a team via Cueva-Cubío del Llanío (3234) and a surface team at Ron Taylor's SubPhones location point. The coordinated teams used radios, and a 1m drill bit drilled through soil and gravel fill below a limestone bed, which seemed to be a possible old



entrance below the rock outcrop. The underground team clearly heard the drilling and, with some digging work, located the end of the drill. With excavations at the surface and underground lasting about an hour,

the underground team were able to exit and make the first through trip. The new entrance, now called Boob Tube (5000), was later stabilised with a drainage tube





fitted into the opening and an unlocked lid fitted to prevent goats

and other animals from getting in.

Using the Boob Tube entrance, well over half a kilometre of new passage was explored and

surveyed heading north and east, and a new sump 4 found. The dry route to this sump requires SRT or ladders as you need to climb up to higher levels and then drop






down to the sump. The route through sump 3 was checked out by Jim Lister but it was found to be a

difficult option and


the dry route is probably the best for pushing in 2024.


One unexpected problem with the Boob Tube entrance is the strong cold draught it emits. It seems that cows in hot weather

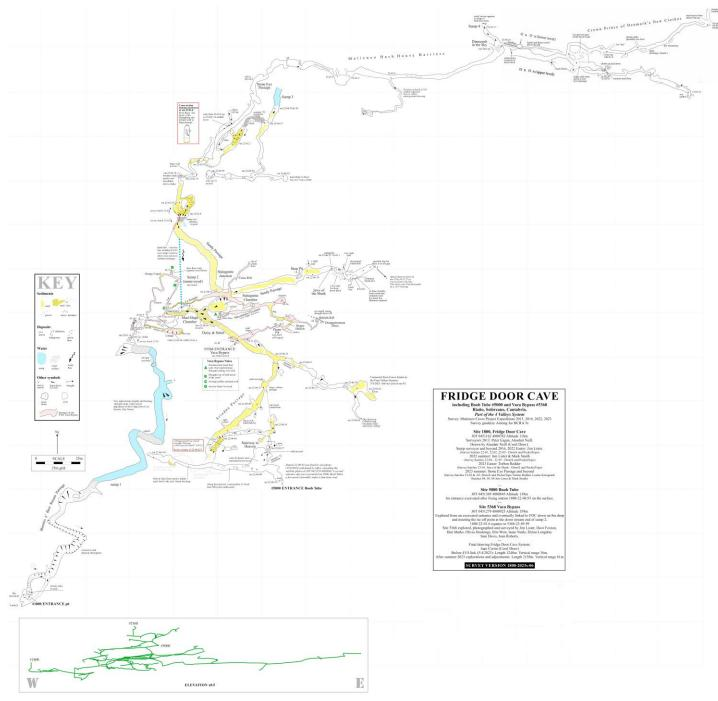


like this and, on one trip by a team who had not been there before, the entrance was hidden due to a cow and calf sitting over the hole! To avoid the animals, the team decided to look above the field for prospects and found a new site Vaca Bypass (5368). Over 5 trips this cave was pushed down a number of pitches and passages that required some technical traversing. Finally, an 8m pitch was dropped to a sump with a diving line belayed off. later identified as the start of Sump 2 in Fridge Door Cave, thus linking into the Four Valleys

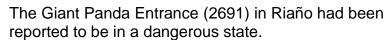
System as well as giving yet another entrance, the 18th. This new find was surveyed to just over 400m.







At Cueva Sin Sendero (5227) digging over two trips found a way on with a further 3m of passage. More work is now needed.



Giant Panda

Over four trips the scaffold and wood shoring were removed and, after trimming some boulders in the spoil walls, a large diameter tube of the same type as installed at SubPhone Entrance was placed in the hole down to about 1.5m from the base with an opening in the side of the tube for access. A "lid" of close-fitting scaffold tubes protects the top and an aluminium ladder was fixed in place for the short climb down. There had been some collapse of loose spoil since 2022: this spoil was removed and the gap to the walls at the base of the tube blocked up with concrete blocks and foam





so further collapse would not fall down and block the base. This work makes the surface entrance shaft safe, but more work is needed at the top of the first underground pitch just past the short, smaller tube placed in the cave a few years ago.



## **Northwest Sector**

#### Hornedo

A lot of effort was put into this area with some 14 new sites/digs found of these the most significant are reported here. A shaft 5328 was found a little to the east of Torca la Vaca (2889) dropping 8m and then a further 2m over farm rubbish with no way on. The main entrance to shaft 3736 has been bulldozed over and a new GPS of an alternative entrance recorded.

Site 5344 is a large depression with three draughting holes. The one on the south was dug and a boulder removed. This accessed a 10m long cave with a rift in sandstone and fractured limestone, with the way on down a 3-4m deep hole that needs more work.

Site 5350 is a narrow draughting slot that was opened up as a 5m ladder pitch into 4m of passage to a back wall with a side passage. This has an overall length of 9m, and work is now needed on a tight section between rocks. There is a good draught and stones rattle down about 7m.

Site 5352 is a 4m slide down into a boulder ruckle with 5m of passage and draught coming up a

narrow slot from a larger space below needing work to progress. Site 5353 is a duck-in entrance to 5m of walking passage. A 2m climb down fluted pillars and calcite reaches a dig with a good draught where stones rattled down for several metres. This dig was worked on over three days to get 5m down to a narrow rift that heads back towards the entrance and a narrow downward tube that appears to break out a metre below where stones bounce away. More work is needed to progress.



#### San Antonio

At Fuente Aguanaz (0713), preparations were made with gear including a short ladder taken in to just prior to sump 1. Here, a drop down in full diving gear had proved awkward. On the trip to take gear through sump 1 to Sarah Jean Inlet, the line broke twice and had to be repaired and later replaced with thicker line. The opportunity was taken to check if there were any inlets in sump 1 that had been missed as the passage and water beyond seemed to be smaller. However, no inlets were found. The pushing trip by Mark Smith and Jim Lister to the end of Sarah Jean Inlet past sump 5b checked ongoing leads, but none were found going or worth continuing. The team notice green pollution coming in and saw it went to the downstream end of Sump 5b. A survey was completed of small finds. The main lead to push in this area is GH Aven as other leads need too much work in this remote location.

The complex shaft system El Suto (3450) was visited on five occasions with some resurveying of

P18

RIGHT HAND (East) SERIES
extended elevation

p34

Survex centre line
elevation facing N

ELECTHAND (West) SERIES
elevation facing N

ELECTHAND (West) SERIES
elevation facing N

the site as well as exploring new sections, adding 77m to the total surveyed length. No way on was found at bottom of left-hand route but a traverse over the top of the big pitch is a possible way on. Some re-bolting is needed at the site.



Torca el Suto

(#3450) San Antonio, Entrambasaguas, Cantabria 30T 445949 4800807 (Datum: ETRS89) Altitude 159m Length 216m Depth 84m

**Left Hand Series** surveyed April 2023 by Alex Ritchie with Oliver Brain and Paul Fairman **Right Hand Series** surveyed March 2023 by members of the Imperial College Caving Club

Final drawing by Juan Corrin in Affinity Designer

## Cobadal

Shaft 3684 a climb of 2m met a slope down to a chamber 3m across with a pitch at its base. To



progress it needs a crowbar to move three rocks to get down the pitch of about 6m. A promising passage can be seen at the bottom.

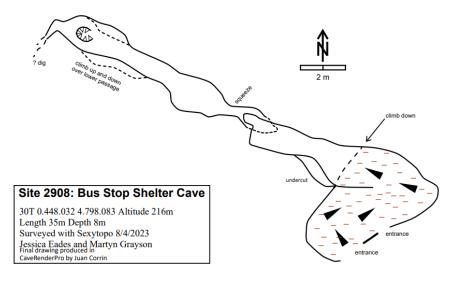
A chamber is visible at the draughting cave 3685, but it needs capping to make progress.

Bus Stop Shelter Cave (2908) was surveyed to 35m with limited prospects.





Fat Boy GT (0613) was checked as part of the Bat Project and found to have bats present. The end of the cave was looked at for a digging prospect. This is possible, but will need scaffolding to secure boulders - a major dig.



The entrance to Sumidero de Cobadal (1930) was found to be passable and the route to the boulder choke above *Wessex Inlet* was checked out. Digging high up in this strongly draughting

choke has much potential.

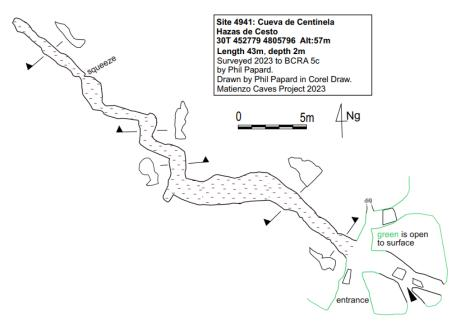
# **Northen Sector**

#### Garzón

Cave 4132 was dug to remove a boulder and was found to be too tight after 17m and 9m depth. Shaft 4242 was dug to 5m depth and length.

### Hazas de Cesto

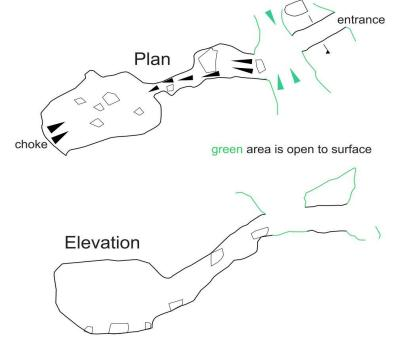
Cueva del Palomas (4004) in Riolastras was checked as part



of the Bat Project and groups of greater and lesser horseshoe bats were identified. The majority were in an area of heavily eroded limestone with a number of gulleys and drops mainly covered by trees. The caves here are clearly fragments of very old systems. Cueva la Centinela (4941) was dug open to a walking passage then pushed beyond a tight section to end after about a further 10m to give a 44m long cave. Gordon worked on excavating a crawl just past this new passage. A dig in an adjacent blocked passage in this site was dug but progress

is slow, and prospects seem low.

Nearby Arch Cave 2 (5361) was explored down a 30 degree slope to a chamber giving a cave length of 18m.







tight bend needs to be enlarged On the east side of the road is an area of well eroded bedrock with a number of small hollows Site 5381 Hazas de Cesto 30T 452892 4805846 Alt:48m and ravines. Length 5m, depth 2m Surveyed 2023 to BCRA 5c One small ravine runs off at right angles to the by Ioan Roberts & Elin West Drawn by Phil Papard in Corel Draw road and, after a few metres, a cave on the north Matienzo Caves Project 2023 wall, Ravine Cave (5381), was found. This went some 5m to a tight section on a bend and needs a very thin person or capping to continue. There is a small draught. 1m 2m Just to the south in a wooded hollow next to the open fields, another cave was discovered on the west wall that ran through the limestone to an exit with two further openings to the surface (Four Entrance Cave, 5382). This was surveyed as a 17m long walking passage. Site 5382 Hazas de Cesto entrance 30T 452883 4805808 Alt:49m 3m deep gully Length 17m, depth 2m Surveyed 2023 to BCRA 5c by Ioan Roberts & Elin West Drawn by Phil Papard in Corel Draw Matienzo Caves Project 2023

Ng

5m

### El Rincón

The resurgence 4867 was pushed and surveyed following lunch at



the nearby El Rincón Bar. It had been assumed only a few tens of metres would need surveying, but the team found 155m of passage, some quite small and sharp. A possible sump was found but the nature of the passage will make access a little awkward. It is probably first worth a look





with a small diving kit to check it is a sump that may go. There is some potential in the hills behind this resurgence for more extensive cave.

### Beranga

Five small caves were found on the south side of the N634: most seemed to be old, abandoned caves now truncated by the road cuttings. The most extensive was Bus Stop Cave (5336) that was surveyed to 80m passing



Rus Stop
Entrance

Entrance

O 10m 20m

Matlock Head

Site 5336 Bus Stop Cave
Beranga
30T 451600 4806553 Alt:70

under the railway.

Another small cave, 5337, was partly explored and more work is needed.

Further to the east three caves in the road cutting were explored, two requiring Juan's extension ladders to reach. The most hazardous part of the exploration was getting across the N634 with the ladder.





Site 5338 Beranga
30T 451834 4806683 Alt:75m
Length 9m, depth 1m
Surveyed 2023 to BCRA 5c and drawn
by Phil Papard in Corel Draw.
Matienzo Caves Project 2023

O 2m 4m

N634

choke close
to site 53339

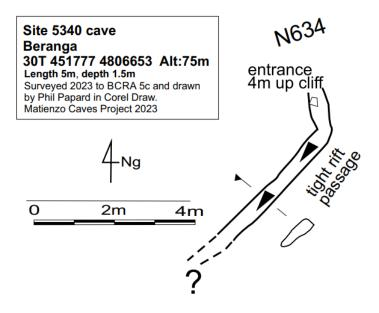
wall contains calcited stream material
Choke w

Cave 5338 is 5m up the rock face and the 9m cave is an excavated crawl to very small hole down with one wall of what appears to be calcited gravel and so may have been part of a very old, larger system. There is a side passage to a choke that may have connected to cave 5339 at the base of the rock face. That hole is an 8m long, 3m deep, blind cave.

Site 5340


choke with very small pit A little to the west is another small cave

(5340) high up. This is a slot in solid limestone that turns to the right to a tight rift needing a very thin person to



explore.

The resurgence (4937) was checked out. This was first explored in 1977 and documented with a sketch in the logbook. The presumed entrance was found to be a dark rock face with water coming over from above. Further up the hill, a draughting hole with an old tree trunk blocking it up was found. On looking carefully at the old sketch, it seems that this is the hole found and explored in 1977. This site needs looking at in 2024, but it requires a



chainsaw to gain access and then some sort of stock proof cover/fence provided.

Villanueva, Ribamontán al Monte - This area is shared with the Club Montaña y Espeleología La Cambera.

Cueva de Covachera (5036) was dug extending this cave to 15m. There is still a good draught at the end.

At the Villanueva resurgence (5023) Jim and Mark dived and pushed sump 4 and surveyed finds





to add 133m to the cave - more work is needed to push this system.

Three other sites were looked at in the Villanueva area: cave 5191 was pushed 5m to a tiny sump and a sink 5345 and shakehole / collapse were located, but neither dug.

At the cave 5192, a descending hole was looked at near the section "b" on the survey but found to be too tight with no draught.

**Moncobe** work carried out with the agreement of the club G.E. Pistruellos.

At El Cubillón, 2538, work was made to complete survey and pushing work. Hilary Step passage was pushed but, after a couple of decorated chambers it was choked with calcite. A pitch that was found at Easter near the end of the system was rigged so Mark Smith could dive the sump. However, at the sump no belay for the line could be found and an undercut in nil visibility was too risky to continue. At the bottom of the pitch, a climb up into a series of chambers that reached a 40mm deep rift with the sound of a stream below.

